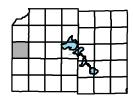



Town of Vermont



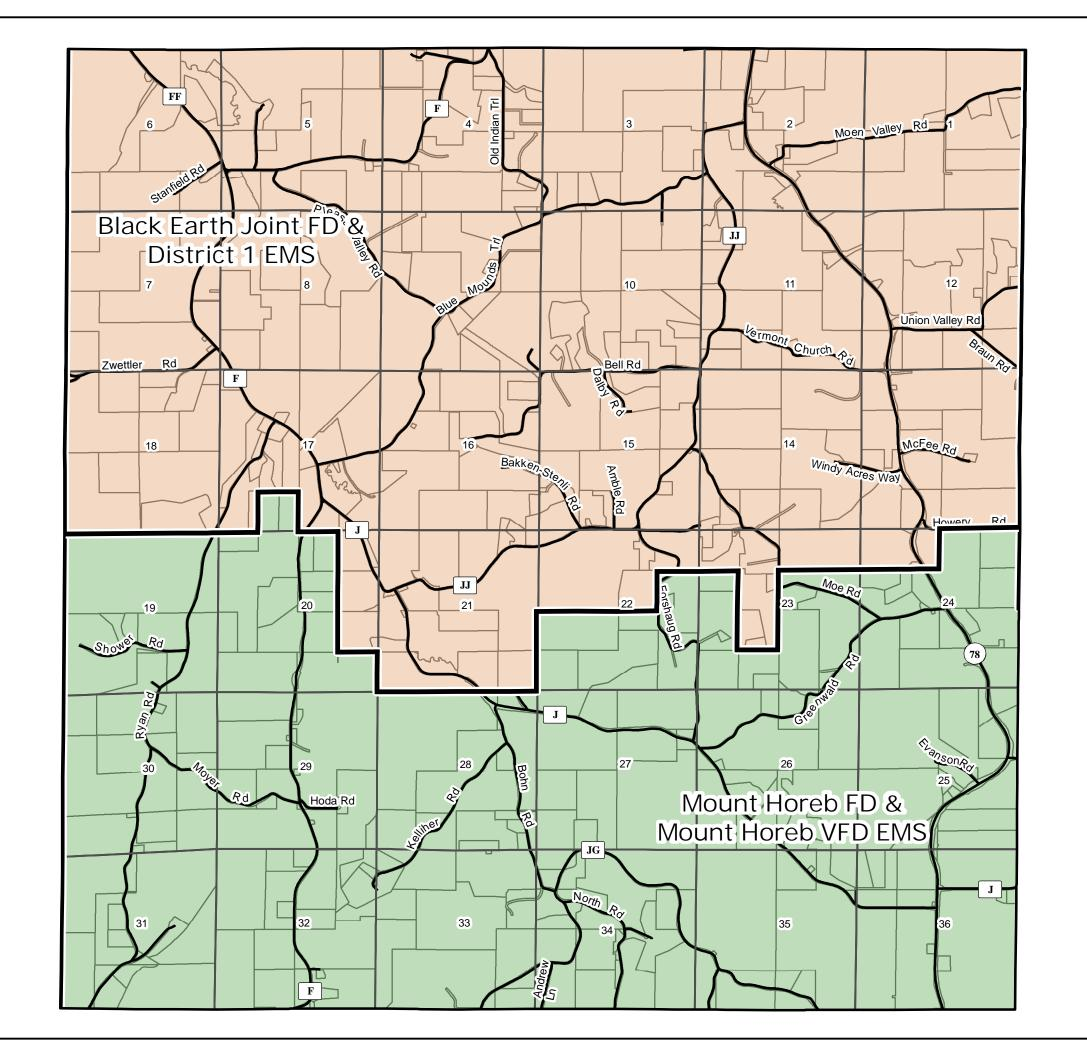
2005 Land Use



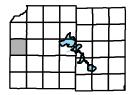
0 0.25 0.5 1 1.5 2 Miles



Source Info: Land Use: 2007, (CARPC) This map was prepared through the Dane County Department of Planning and Development in conjuction with the Dane County Land & Water Resources Department, Dane County Land Information Office and the Dane County Community Analysis & Planning Division.



Town of Vermont



EMS, Fire District and Sheriff Precinct

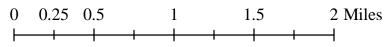
The entire Town of Vermont is within the W2 (Whiskey 2) Sheriff Precinct.

The Black Earth Joint Fire Department is located at 711 Blue Mounds ST
Black Earth, WI 53515

The Mount Horeb Fire Department is located at 120 S First ST
Mount Horeb, WI 53572

District One EMS Station is located at 316 W. Commercial St Mazomanie, WI 53560

Oct., 2008





Source Info: EMS Districts: 2007, (DCLIO) Fire Districts: 2007, (DCLIO) Sheriff Districts: 2007, (DCLIO) This map was prepared through the Dane County Department of Planning and Development in conjuction with the Dane County Land & Water Resources Department, Dane County Land Information Office and the Dane County Community Analysis & Planning Division.